
SAT : INSAT-3D IMG IMG_TIR1_TEMP 10.8 um 19-05-2020/(1230 to 1256) GMT 19-05-2020/(1800 to 1826) IST



L1C Mercator



Legend: WCB - Westcentral Bay of Bengal

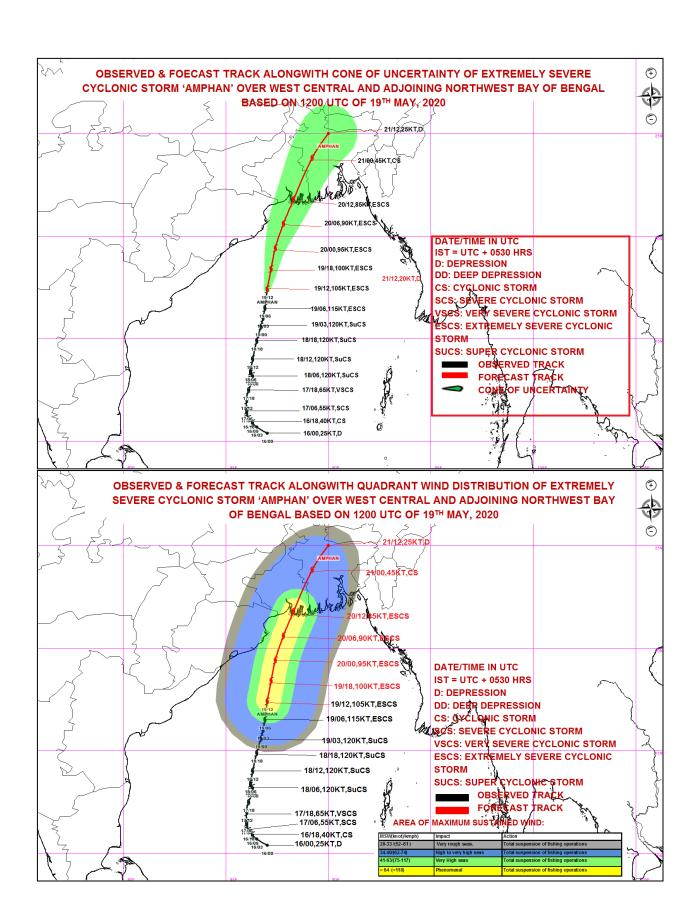
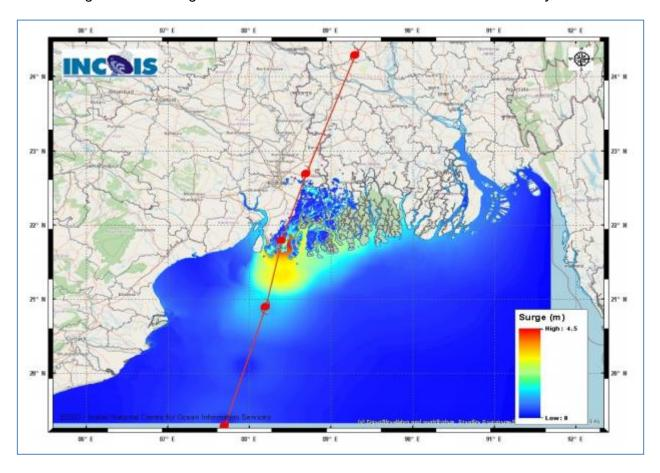
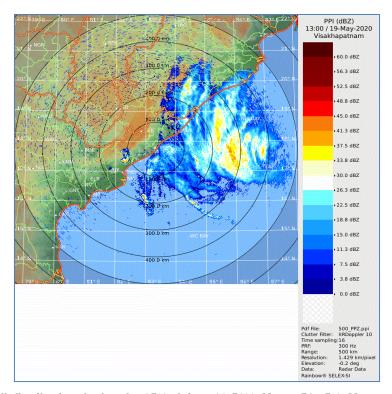


Figure: Storm Surge forecast from INCOIS issued at 1800 IST of 19th May 2020



Storm Surge of about 4-5 meters above Astronomical Tide is likely to inundate low lying areas of south & north 24 Parganas and about 3-4 meters over the low lying areas of East Medinipur District of West Bengal during the time of Landfall.

Figure: Reflectivity of Vishakhapatnam Doppler Weather Radar at 1830 hrs IST of 19th May 2020



Spatial rainfall distribution: Isolated: <25%, A few: 26-50%, Many: 51-75%, Most: 76-100% Rainfall amount (mm): Heavy rain: 64.5 – 115.5, Very heavy rain: 115.6 – 204.4, Extremely heavy rain: 204.5 or more.